



MIGHTY 190

The "Mighty 190" is a local promotion and tourism collaboration to promote the natural amenities and communities located in southeastern Tulare County along State Route 190. Known as the "Mighty 190", SR-190 serves as the gateway to groves of giant sequoias (the largest trees in the world) located in Tulare County, and is highlighted by the world-famous Trail of 100 Giants.

- SEQUOIA NATIONAL FOREST GIANT SEQUOIA NATIONAL MONUMENT
 - SUCCESS LAKE
 BALCH PARK
 CITY OF PORTERVILLE
 - TULE RIVER INDIAN RESERVATION
 - SPRINGVILLE
 CAMP NELSON
 PONDEROSA





The "Mighty 190" is the access to countless outdoor adventures, including world class biking, camping, fishing, hiking, hunting, off-road vehicles, rock climbing, and more! Enjoy the Mighty190 and begin making your memories.

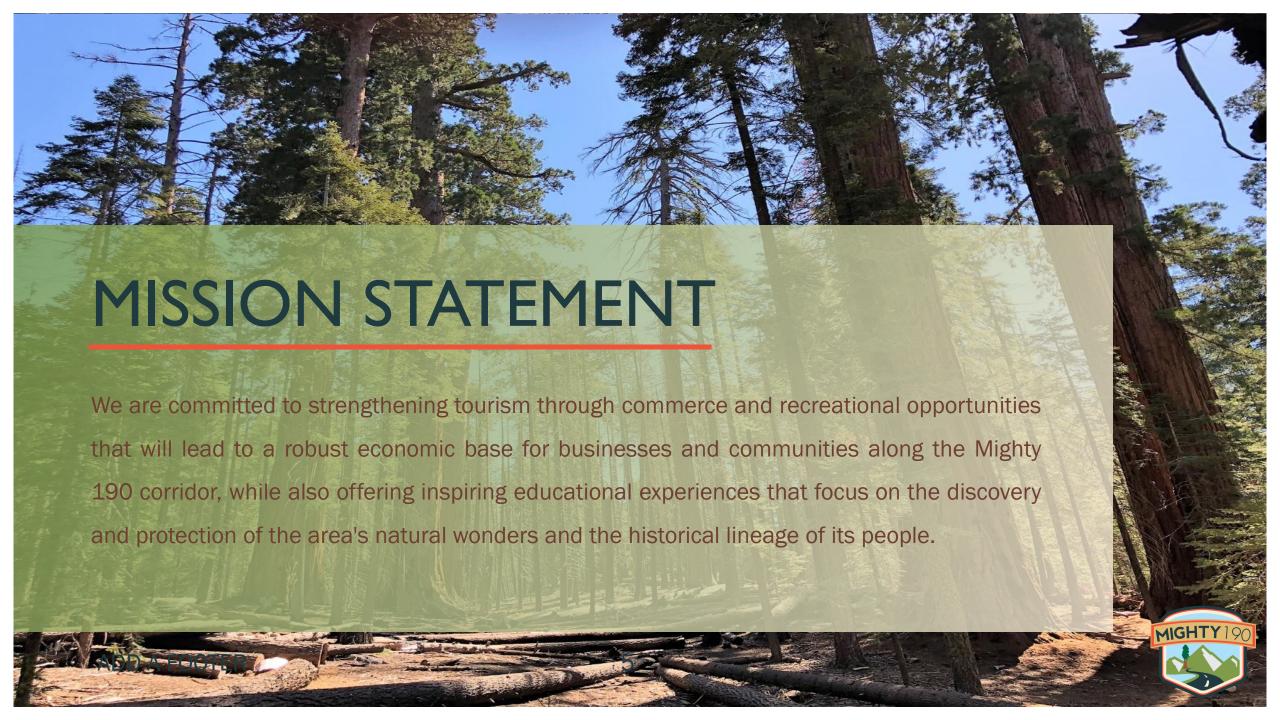


BUILDING PARTNERSHIPS

U.S. Army Corps of Engineers **U.S. Forest Service** California Highway Patrol **Tule River Tribal Council County of Tulare** City of Porterville Porterville Chamber of Commerce **Springville Chamber of Commerce** Porterville Unified School District **Tule River Parkway Association** Porterville Museum Springville Inn **Golden Trout Pack Train Tulare County Audubon Society** WildPlaces

It began on September 13, 2016 as the Highway 190/Western Divide Highway Snow Removal committee, and evolved into what is now Mighty 190 South County Tourism Group.





MILESTONES

- Collaboration led to the gate at Highway 190 and M-107 to remain open longer than in previous years
- Developed and adopted "Mighty190" branding and logo
- Completed Strategic Planning
- Mighty 190 Website Domain purchased
- Social media accounts created
- Informational board and restrooms at Success Lake Vista Point installed by U.S. Army Corps of Engineers



BRAND DEVELOPMENT



BRAND GUIDE for Mighty 190

font pairings

pallette

TITLE PAIRING ABSIDE FUTURA PRO LIGHT Subtitle

Paragraph text

SelphiaFutura Bk BT

























